ON TOUR WITH THE BUGGY

FIEBERBRUNN

ON TOUR WITH THE BUGGY: MITTERMOOS TOUR

Starting point: Centre of Fieberbrunn. You walk along the river (gravel road) until Rosenegg (behind the parking lot of SPAR supermarket). At the fork in the road turn left in direction Lehen. Go uphill along the asphalt road until the hotel chalets Großlehen where you can watch the cosy cows; walk on until the next fork, there follow the hamlet Mittermoos and reach the Gebraweg. Follow the Gebraweg, cross at the inn Auwirt the street and walk along the river into the centre.



ON TOUR WITH THE BUGGY: DANDLER - ROTACHE - HÖHENWEG - TOUR

Commence the tour at the centre of Fieberbrunn and follow the river (gravel road) in direction Pfaffenschwendt, pass the underpass. You arrive at the inn Dandler. After the inn you follow the path: Pay attention at the right handside you can watch the little water wheels. Walk on and at the fork turn left and follow the asphalt road. **Tip:** Take a cooling on hot, sunny days at the brook. Follow the road until you arrive at the carpenter's Hauser, there you cross the bridge and turn right in front of agricultural machinery Fleckl. Succeed the path until the hamlet Rotache. At the next fork turn left, pass the farms and get to the "Höhenweg" (gravel road). Walk on, turn left at the farm "Nieding" and go along the river back to the centre.

Possible with buggy (asphalt road and fine gravel)

ON TOUR WITH THE BUGGY: WALK ALONG THE RIVER

Start in the centre of Fieberbrunn. Follow the river (gravel road) to the direction St. Johann in Tirol. Pass the skater park until Rosenegg (behind the parking lot of SPAR supermarket), at the fork walk straight on, pass the soccer field. Tip: On the right handside you can discover a playground (is accessible outside school hours). At the next fork turn left and right. Follow the gravel road, pass the bridge and walk on as far as you want – same path back. Alternative cross the street, walk uphill through the housing estate, turn right at the fork and follow the asphalt road. Turn left at the underpass and follow the street until the inn Obermair (refreshments). Cross the street, turn left and follow the river. Alternative take the bus back to the starting point.

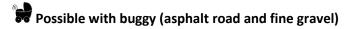
Possible with buggy (asphalt road and fine gravel)

ON TOUR WITH THE BUGGY: GASTHOF OBERMAIR – GRUBERAU OR ENTERPFARR – RIVER

Behind the inn Obermair (refreshments) walk along Schradlbühel (short time uphill) until you reach the underpass – turn left in direction Alte Straße. Follow the asphalt road and at the hamlet Gruberau turn left, pass the housing estate, cross the street and follow the river to the starting point. Alternative: Take the bus from Gruberau back to the starting point.

Possible with buggy (asphalt road and fine gravel)

Alternative turn not left at the hamlet Gruberau, follow instead the asphalt road in direction Enterpfarr. Pass the farms until you reach a chapel. At the fork turn left, cross the highway and follow the gravel road next to the river to the starting point (or take the bus back).



ON TOUR WITH THE BUGGY: LAUCHSEE – SCHWEINESTEN

Start the tour in the centre. Turn left in front of the church and go uphill. Opposite of the kindergarten turn left. Take a break at the playground in the forest. Walk on until you reach the lake Lauchsee – turn left at the fork. Tip: If it's sunny and hot take a cooling at the lake!

Follow the path until you reach the farm – turn left to the hamlet Schweinesten and at the next fork turn left again to get back to the centre.



ON TOUR WITH THE BUGGY: GONDOLA STATION – CAMPINGSITE TOUR

Starting point: Valley station of the gondola in Fieberbrunn. Pass the parking lot of the gondola, take the first fork left and the next right. Then go two times left until you reach the starting point. **Tip:** At the campsite is a paid trampoline.



ON TOUR WITH THE BUGGY: SCHÖNAU PERTRACH – SCHLOSSBERG – ROSENEGG

Commence the tour in the centre/at the tourist office. Pass the brigde, turn right, walk until the fork then turn left and follow the asphalt road uphill. At the next fork turn left and pass the farms. Next to the gravel road is a bench for taking a break. If you reach the underpass turn left and follow the road downhill until Schlosshotel Rosenegg. Turn left and reach Café Roseneck (refreshments) or Café Mali Brotkultur (refreshments). Then walk to the river, turn left and walk to the centre.

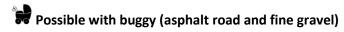


WAIDRING

ON TOUR WITH THE BUGGY: SAGENWEG NEW (SUMMER 2021)

Start at the Hausberglift (behind the local authority). Walk uphill the field path until you reach the "Dorfgrille" (station of the Sagenweg). Then follow the signs, walk through the forest and pass the stations until you arrive at the parking lot Oberweißbach (tip for sunny and hot days: Cooling at the brook!). Pass the highway, turn left and follow the gravel road. Beneath the river you can find several benches for resting. Pass a little waterfall, turning right you reach the old mill called Hackerschmiede.

Walk through the housing estate, pass the street, take the next fork left (opposite of the SPAR supermarket), pass the houses in the Elmbachweg until reaching the dam. Follow the signs until Hintergasse. **Tip:** Beneath the path are benches for resting.



ON TOUR WITH THE BUGGY: WEISSBACHSCHLUCHT TOUR

Commence the tour at the parking lot "Weißbach". Take the right gravel road. Follow the gravel road through the scenic Weißbachschlucht until the bridge and pass it. At the fork you pass a cosy place for resting (Kohlstatt-Leitstallen), turn left and follow the street until the chapel Rechensau. Turn left and walk to the inn Oberweissbach back to the starting point. **Tip:** On sunny and hot days take a cooling at the brook. A great playground, an archery parcour and animals you can find at the inn Oberweißbach.



ON TOUR WITH THE BUGGY: AUERGASSE

Starting point: Valley station in Steinplatte in Waidring (**tip:** Visit the Glockendorf Tirol) and the street along the hamlet Rettenmoos/Schredergasse to the cycle path and further on to the Auergasse. Pass the main road, follow the gravel road until you reach the Pillerseestraße. At the End of the path turn left and go back to the centre.



ON TOUR WITH THE BUGGY: HAUSGASSE/ENTHGRIEß

Start the tour at the centre, pass the Schnapsbrennerei Brandtner, turn left to the meadow way and visit the beautiful chapel Blachholz. Walk on until you reach the Genussladen Seibl (refreshments). Back along the cyclehikingpath to the starting point.



ON TOUR WITH THE BUGGY: SCHWIMMBAD TOUR

Starting point is the valley station Steinplatte in Waidring (**tip:** Visit the Glockendorf Tirol). Pass the gondola, turn right by the underpass and go on to Rettenmoos. At the hamlet turn right and follow the street through the forest until the bridge. Turn right after the bridge and walk along the dam, along the Elmbachweg and follow the street to the swimmingpool. Go on via the Achenweg and via the Pillerseestraße back to the centre. Tip: Short cut via the Hintergasse.

Possible with buggy (asphalt road and fine gravel)

ON TOUR WITH THE BUGGY: SCHÄFERAU

Start the tour in direction Pillersee via the Achenweg (left side), pass the little waterfall, walk there on the right side until the End. Tip: Take a cooling on hot, sunny days at the brook. Walk the short part uphill on the asphalt road until the bridge, called "Schöttlbrücke", then turn left and take the gravel road – with the beautiful sight to the Steinplatte – until the chapel Schäferau (still rest area). Go on until the kneipp facility Seisenbach (perfect place for taking a picnic or a cooling in the water) and back to the hamlet Unterwasser.



Possible with buggy (asphalt road and fine gravel)

ON TOUR WITH THE BUGGY: DURCHKASERALM

Take the gondola or the car (toll road, subject to a charge) to the Steinplatte. Start at the parking lot Steinplatte, take the gravel road on the left side until the Durchkaseralmen. Same route back. Tip: Nice playground in the forest for taking a break.



Possible with buggy (asphalt road and fine gravel)

ON TOUR WITH THE BUGGY: STALLENALM – WINKELMOOSALM – SCHWARZLOFERALM – MÖSERALM

Take the gondola to the Steinplatte and pass the Stallenalm (refreshments) until you arrive at the Höhenstraße. From there pass the scenic landscape to the Schwarzloferalm via the Möseralm back to the gondola station. Tip: Visit the Triassic Park with the dinosaurs, stalactite cavern a lot more!



Possible with buggy (asphalt road and fine gravel)

ST.ULRICH AM PILLERSEE

ON TOUR WITH THE BUGGY: PILLERSEE - TOUR

Starting point is the parking lot in the centre or at the Pillersee. Turn left, take the right side of the lake and follow the gravel road until reaching the kiosk (refreshments). Tip: Nearby the kiosk try stand up paddling, the marble parcours or visit the playground. Back the same route. Next to the road you can find several benches for resting.



Possible with buggy (fine gravel)

ON TOUR WITH THE BUGGY: TOUR ALONG THE VILLAGE

Commence the tour in the centre of St. Ulrich. Turn right after the Seewirt and walk along the hamlet Wieben, pass the chapel. At the next fork turn left and follow the brook, called Grieselbach along the cycle-hikingpath. At the fork turn left – alternative right and walk until the cosy restplace, called Grieselbachmühle, where you can refill your water for free – and walk back to the centre.



Possible with buggy (asphalt road and fine gravel)

ON TOUR WITH THE BUGGY: HAMLET TOUR

Staringpoint: Parking lot in the centre or at the Pillersee. Take the road via the small bridge, walk straight on and turn right (after Neuwieben) in direction Weißleiten, bend to the hamlet Au until you reach the Strasserwirt (refreshments). Tip: Horse riding is possible (registration necessary) at the Strasserwirt. Walk via the cycle-hiking path (nice rest area opposite of the Strasserwirt, where you can refill your water) back to the centre of St. Ulrich. **Tip:** Beneath the street are benches for resting.



Possible with buggy (asphalt road and fine gravel)

ON TOUR WITH THE BUGGY: TOUR AROUND FLECKEN

Start the tour at the parking lot at the gondola station Pillersee (there is a small playground). Turn behind Intersport Günther left and take the gravel road until the hamlet Flecken with the beautiful, old farms and chapels. Follow the asphal road until you reach the next fork, turn two times left and walk along the cycle-hikingpath back to the starting point. **Tip:** On the way back there is a bird observation tower.

Possible with buggy (asphalt road and fine gravel)

HOCHFILZEN

ON TOUR WITH THE BUGGY: "GRIESSNER HOCHMOOR" (MOORLAND)

Starting point is the parking lot "Kulturhaus" in the center of Hochfilzen. From there you walk through the underpass and the to the right direction "Regio Tech". There you turn right again and follow the cycle-hiking path to Leogang until you reach the lake "Griessensee" and the inn "Griessner Seealm" (refreshments). At the lake you can find a bird observation tower from where you can see countless types of birds.

Possible with buggy (asphalt road) walking time about 1 hour

ON TOUR WITH THE BUGGY: TOUR AROUND THE BUCHENSTEINWAND

Starting point is the parking lot at the inn ""Warmingerhof". From there you pass the biathlon wc trail sign and walk on the gravel road as far as you want. The complete route is app. 20 km long, you can short cut the tour and take the bus (free of charge with your guestcard) back to the starting point.

Possible with buggy (asphalt road/ fine and coarse gravel), time: depends on how far you walk

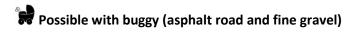
ON TOUR WITH THE BUGGY: TOUR TO THE BERGBAHN PILLERSEE

Starting point is Pension Elisabeth (centre of St. Jakob, opposite of the church). Behind the pension turn right, walk via the sports field to the recycling area and at the next fork turn left (watch the signs) and go on to the hamlet Reith until arriving at the hotel Kitzspitz/Bergbahn Pillersee. **Tip:** You can find a small playground next to the Bergbahn Pillersee. Back the same gravel road.

Possible with buggy (asphalt road and fine gravel)

ON TOUR WITH THE BUGGY: SAHAT TOUR

Start the tour at the inn Post. Walk along the Jacob-/consciounesspath (**tip:** take a break at the 'Radlerrast' with the great playground) and walk to the chapel Sahat. Turn left and follow the Filzenweg until the next fork. Turn left and turn left at the next fork. After a short uphill turn right and follow the Pfarrgasse back to the centre.



ON TOUR WITH THE BUGGY: MÜHLAU TOUR

Commence the tour from the centre. Follow the Pfarrgasse, pass the ,Radlerrast' (cosy place for resting with a great playground), turn left until you reach the main streat. Pass the street and after a right bend walk on to the hamlet Mühlau. Follow the short uphill gravel road and turn left. Follow the gravel road, reaching the fork turn left and walk downhill to the sports field. Turn left and reach the centre.



ST. JAKOB IN HAUS

CENTER TO THE MOUNTAIN RAILWAY PILLERSEE OR FURTHER TO THE INN "STRASSERWIRT"

Starting point is the center of St. Jakob in Haus. You pass "Pension Elisabeth" and turn right on the "Sportplatzweg" to "Bau- und Recyclinghof". At the crossing take the path to the right and walk straight ahead to the bottom station of the mountain railway "Bergbahn Pillersee". From there you can also walk on to the hamlets "Flecken", "Rossau" and "Schwendt" to the bakery "Hörfarter" and to the inn "Strasserwirt".



HAMLET TOUR

Starting point is the inn "Gasthof Post". From there you walk along the St. James pilgrim trail "Jakobs-bzw. Besinnungsweg" to the farmhouse "Sahaten". There you turn left to "Mühlbichl" and further on to the hamlet "Moosbach". There you cross the street and take the "Rettenbachweg" and then a hiking track called "Gengsteig" to the hamlet "Mühlau". There you turn right and follow the "Buchensteinwand"-lap slightly uphill and then to the left and past the soccer field back to the starting point.

